AGENDA REGULAR DRAINAGE MEETING Monday, June 22, 2020 10:30 AM Large Conference Room

Due to Covid-19 health concerns, this meeting will be open to the public via conference call only. The meeting date and time will remain the same. You may call at that time to access the hearing by following the instructions below:

To access the meeting call: 1-(312)-626-6799, when prompted enter meeting ID code: 662 016 552

You can also access the meeting online at:

https://zoom.us/j/662016552

- 1. Open Meeting
- 2. Approve Agenda
- 3. DD H-F 2 WO 286 Discuss W Possible Action Request For Tile Upsize DD H-F 2 - Landon Aldinger has requested a tile upsize on Joint Drainage District H-F 2, Hardin County WO # 286. Franklin County Trustees will also be in attendance electronically for discussion on this Joint Drainage District work order.

Documents:

DD H-F 2 WO 286.PDF DD H-F2 WO 286 INVESTIGATION SUMMARY 05_14_20.PDF

- 4. Other Business
- 5. Adjourn Meeting



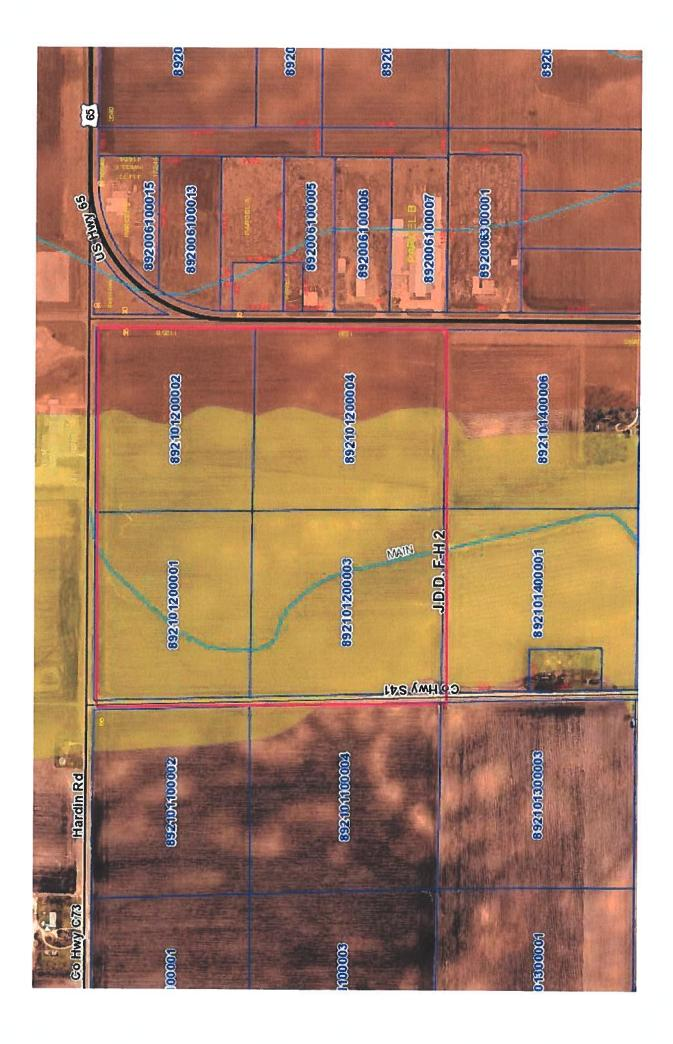
Drainage Work Order Request For RepairHardin County

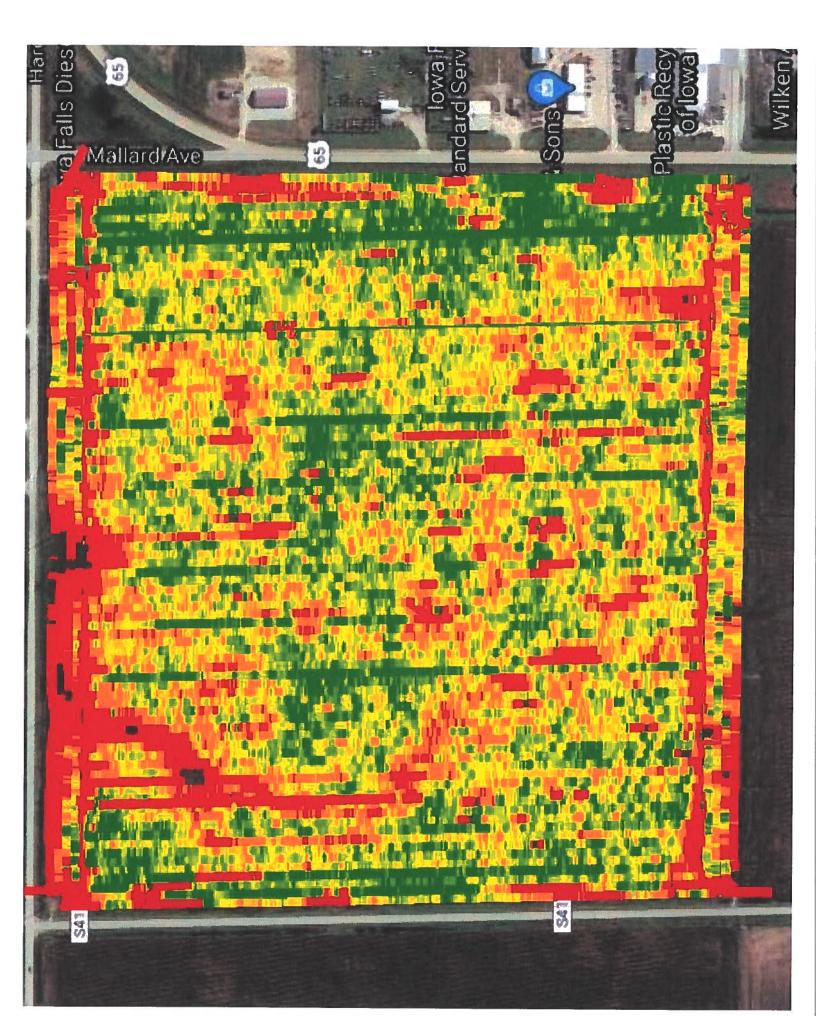
Approved:				Date:		
For Office Use Only						
				Eldora, IA 50627 Phone (641) 939-8111 Fax (641) 939-8245		
Please reference work order # and send statement for services to:				Hardin County Auditor's Office Attn: Drainage Clerk 1215 Edgington Ave, Suite 1		
Repaired By:				Date:		
Repair labor, materia	ls and equipment:					
Description:	DD H-F 2 - Landon Aldinger reports tile is not flowing like it should, and has had standing water at odd times of the year, and excessive water this past season, unlike years past. Landon included a crop yield map. Landon is requesting investigation.					
Landowner (if different):	Arlene Hamilton					
Contact Email:	lmaldinger@gmail.co	om				
Contact Phone:	(515) 689-1842					
Requested By:	Landon Aldinger					
Location/GIS:	89-21-01-200-001	_				
Sec-Twp-Rge:	01-89-21	Qtr Sec:	NW Corner, SW (Corn∈		
Drainage District:	DDs\DD H-F 2 (51211	1)				
Work Order #:	WO00000286					
Date:	3/5/2020					



Drainage Work Order Request For RepairHardin County

Pate:	3/5/2020		
Vork Order #:	WO00000286		
Prainage District:	DDs\DD H-F 2 (51211)		
ec-Twp-Rge:	01-89-21	W Corne	
ocation/GIS:	89-21-01-200-001		
equested By:	Landon Aldinger		
ontact Phone:	(515) 689-1842	····	
ontact Email:	lmaldinger@gmail.com		
ndowner (if different):	Arlene Hamilton		
epair labor, material	standing water at odd times of the year, and ex years past. Landon included a crop yield map. L		
epaired By:		Date:	
ease reference work	c order # and send statement for services to:	Hardin County Auditor's Office Attn: Drainage Clerk 1215 Edgington Ave, Suite 1 Eldora, IA 50627 Phone (641) 939-8111 Fax (641) 939-8245	
Office Use Only			
pproved:			





RESOLUTION 2016-18

FRANKLIN COUNTY INVESTIGATION OF DRAINAGE DISTRICTS PER REQUESTS

INVESTIGATION OF DRAINAG	Police 4 Col. Conference of the Sea areas and the Sea areas areas and the Sea areas areas areas and the Sea areas areas areas are areas areas and the Sea areas areas areas areas are areas areas areas are areas areas are areas ar
NOW, on this 3/ st day of May	_, 2016, the following resolution was presented to the
Board of Supervisors acting as Drainage District Trustees	
WHEREAS, said Trustees believe that it is in the bes	t interests of drainage districts that individuals,
landowners, or entities making requests for district investi	gation of repairs be responsible for the costs of those
investigations in the event that the source of the need for a	
the drainage district facilities or no problem is found and t	-
open ditch.	· · · · · ·
BE IT RESOLVED that in the event any individual o	or entity makes a request to the drainage district to
investigate proposed repairs which require the district to e	
repairs, feasibility of repairs, or any other costs incurred ir	
the event in the course of investigation it is discovered tha	
are not under the drainage district's control, then the indiv	
investigation shall be responsible for payment of any expe	·
results in no problem discovered, said requestor is respons	
district. This does not apply to drainage district facilities t	· · ·
district finds a problem with district facilities, then said dis	
ncurred by the district as allowed by Iowa Code.	- 11
The Board of Supervisors acting as Drainage Distri	ict Trustees authorize the Franklin County Auditor to
prepare the necessary form for the individual, landowner, or	·
open ditches) in a form necessary to carry out the intent of	•
BE IT DULY ADOPTED this 31st day of May, 2016, wit	h the vote thereon being as follows:
AYES: Eberling, McVicker, Nolte	and and agues to the towns of this Develop
NAYS: ABSENT/NOT VOTING:	read and agree to the terms of this Resolution:
RANKLIN COUNTY BOARD OF SUPERVISORS	Requestor
Corey Perling, Chairman	
Dan Willed	Date
Bary M'Uchen Gary McVicker	Drainage District
0 1 1 1 1 1 1	i irainaga i lietwot

ATTEST:

Michelle S. Giddings, Auditor & Clerk to Board

Drainage District:

H-F #2

Investigation/Repair Summary:

- Landowner in the NE¼ of Section 1, Township 89 North, Range 21 West reported inadequate drainage performance of the Main tile, with occasional standing water which was worse over the last year.
- Visually observed the assumed Main tile route between the outlet in the NW% NE% of Section 12, and County Highway C73 (north side of the property affected) and found the following:
 - Excessive moisture was observed in the affected property near the assumed Main tile route on the south side of County Highway C73 (no intakes visible at County Highway C73).
 - o The 24-inch VCP tile outlet at the concrete headwall was found to be freely flowing with some water found to be leaking along the bottom side and no rodent guard. On the upstream side of the headwall significant erosion has taken place, exposing the tile.
 - Only one area on the affected property was found to have signs of potential problems within the tile. A slight depression in the soil with tile shards on the surface were found on the side of the grass swale on the assumed Main tile route.

Contractor Time and Materials (spent while CGA was on-site):

None recorded as only visual observation was performed.

Additional Actions Recommended:

Further investigation is necessary to determine what is causing the reduction in drainage for the described property. CGA recommends the following:

- Excavate at County Highway C73 north of the affected property and use a tile locator to determine if the Main tile runs beneath the areas of excessive moisture as well as to determine if any blockages exist within the flowline.
- Excavate at the location where the depression and tile shards were found to determine if a collapse may have occurred on the Main tile, and repair if necessary.

CGA also recommends that the soil at the Main tile outlet headwall be re-graded and stabilized with engineering fabric and erosion stone and a rodent guard installed at the outlet.




CONSTRUCTION ENGINEERING OBSERVATION REPORT	DATE:	5/4/20
	DAYS OF WEEK:	
PROJECT NUMBER:		SMTWTFS
COUNTY, ROUTE, ROAD:	SHEET NO.	OF(
LOCATION: 2 // SHI		
LOCATION: Co Huny S4/ AND C73, SE	Clupp.	
DESCRIPTION OF WORK AND MATERIAL USED	FOR EACH OPERATION, IN	CLUDING CONTRACTOR/SUB
NAME, ITEM NO. AND LOCATION CLOUDY	55° BREEZY FROM	EAST, day conpitions
TROVE TO 1/41/4 COR. WHERE	DO H.F. 2 CROSSES	C73 @ WET
Spots IN FIRED. WHEN EVER IT	RAINS, WATER SITE O	N BOOM SIDES OF C73.
COULD NOT FIND ANY INTAKES	WHERE I THINK IT	SHOULD CROSS
DROVE TO SOUTH TO FIND	OUTLIET. AT OLD 1	RR BRIDGE ON E
SHOR OF 641, FOUND OUTLET IN C	one HEADWALL 24"C	LANTILE & FLOWING
CLEANLY AND CREEKER INTO CREEK	2 and N. SYDE OLD R	R BRIDGE.
CLAY TILE IS WASHED OUT WITH	GIRT MISSING UPSTRA	om From Happyone
THE IS INCOMED IN CONCRETE. WO	DUKED UP STREAM TO IN	UKSTICATE PMA DROBLEDS
FORMO NONE FOUND VIENLY FEW	TILE CHAROS ON ROY	K CLEARLY MARKED OVE
By Lay OF THE LAWD. TO INVE	STIGATE FURTHER I	would die up Tive
@ SOUTH PROP. LINE, LOCATE TILE	TO NORTH, AND MAKE	asura wet spots
HOUR TIME GOING THOU THEM.		
	.73	
WET BAIRCE		
CRI		
2		
		300000
diret missing ALONG	. TILE ENCASEMENT	
(Co)		
I Certify that the work described in this report was incorp	porated into this contract unless	otherwise noted.
Observer's Signature:	Date Prepared:	5/4/20
Reviewed by:	Engineer	' /
		Date Reviewed

DATE:

CONSTRUCTION ENGINEERING

STANDING ON OLD RR BERM, LOOKING N. @ HEADWALL



HEADWALL IS FUNCTIONING WELL, HAS LEAKE BOTTOM TILE.



BACKSIDE OF HEADWALL, CLAY TILE IS ENCASED IN CONC



WHITER ERODING CONC. ENCASEMENT @ HEADWALL




LOOKING UPSTRIEAM IN GRASS SWALE


UPSTREAM ON THE ROUTE

LOOKING NW ON THE ROUTE

· LOOKING NORTH, ALMOST TO LANDONS FIELD



SUGHT DEPRESSION WITH TILE CHARD, BIG TILE.



· THE ROUTE LOOKING N. @ (E-W) SOUTH PROP LINE



N-W IN LANDONS FIRED CO. HWY INTERSTECTION IN BACKGROUND 600KW6